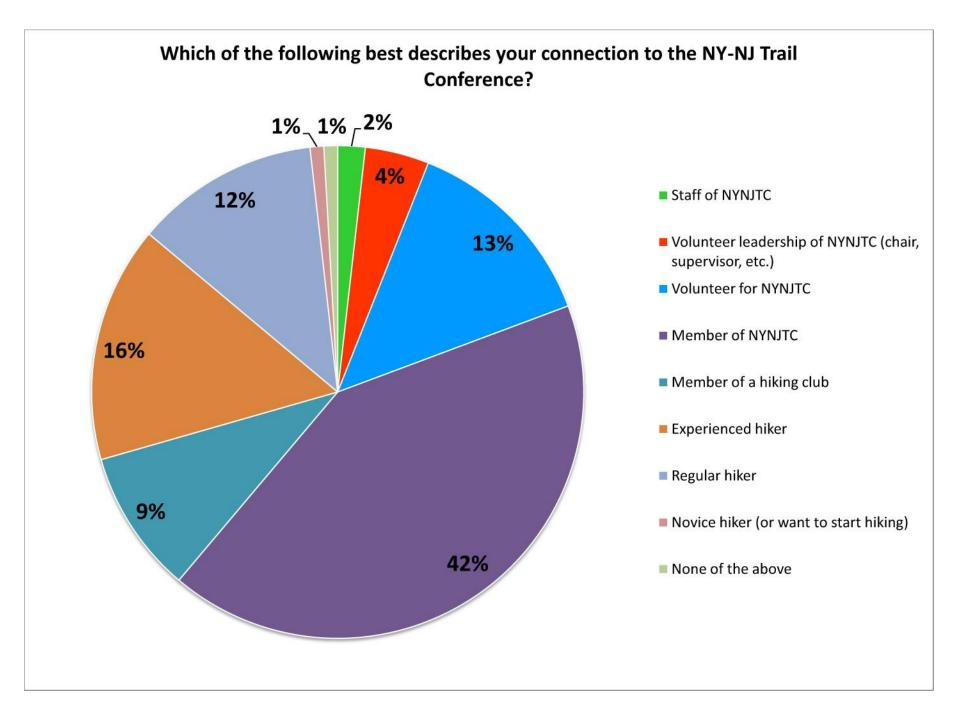
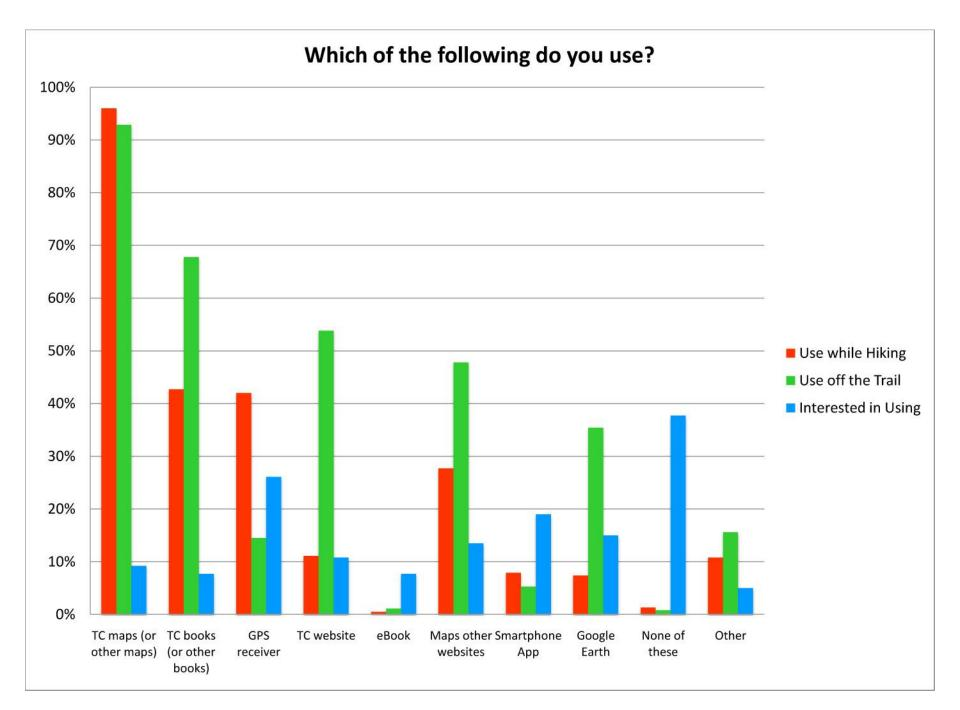
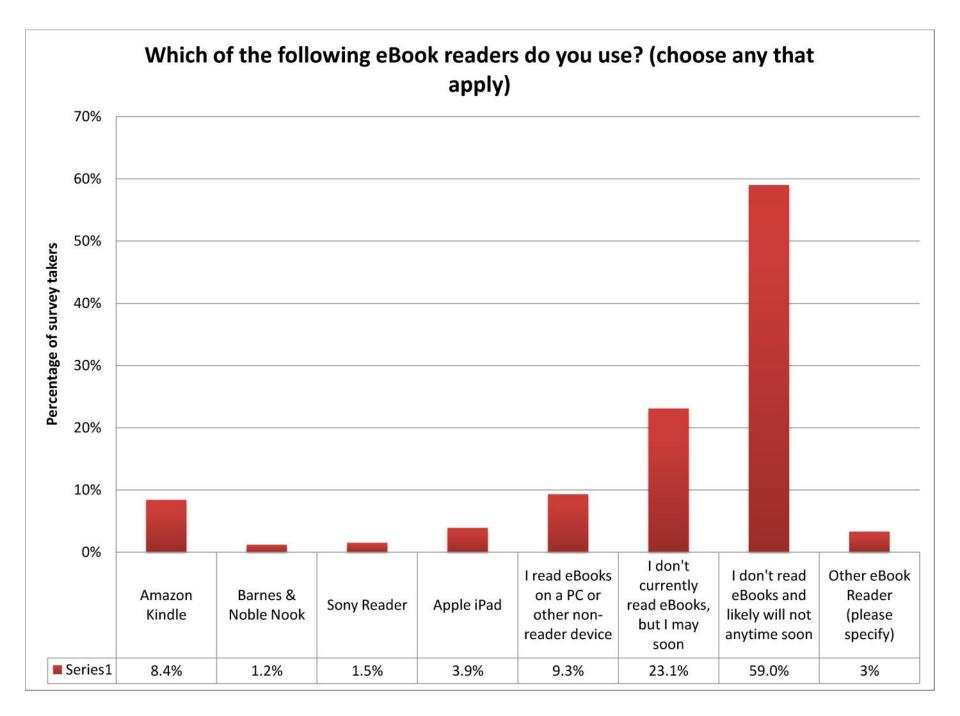


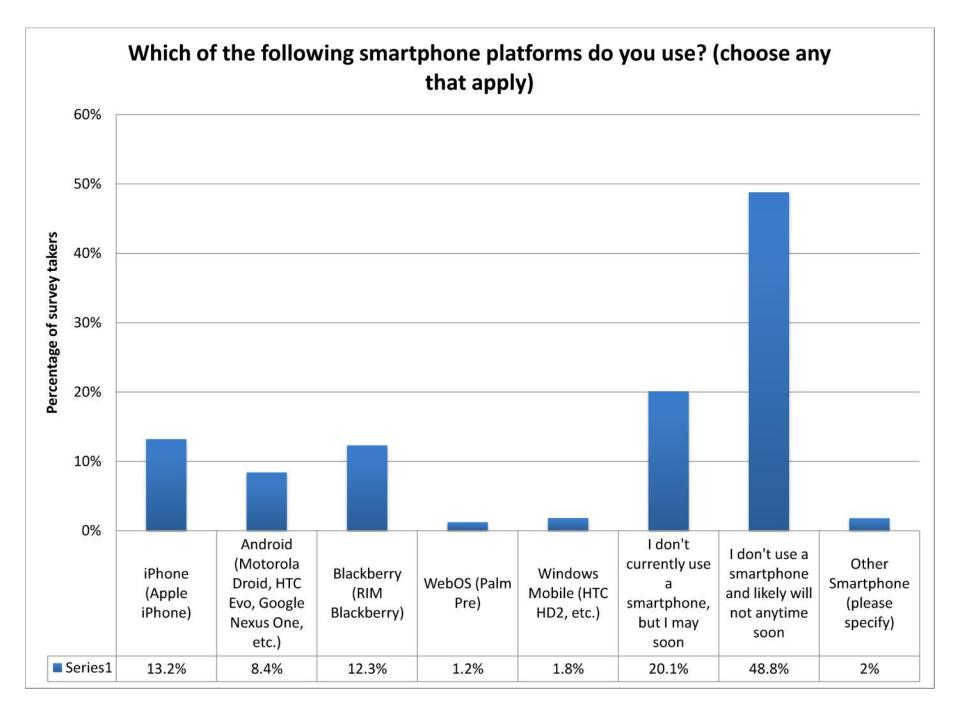
## Trail Conference Publications in the Digital Age – Publications Survey

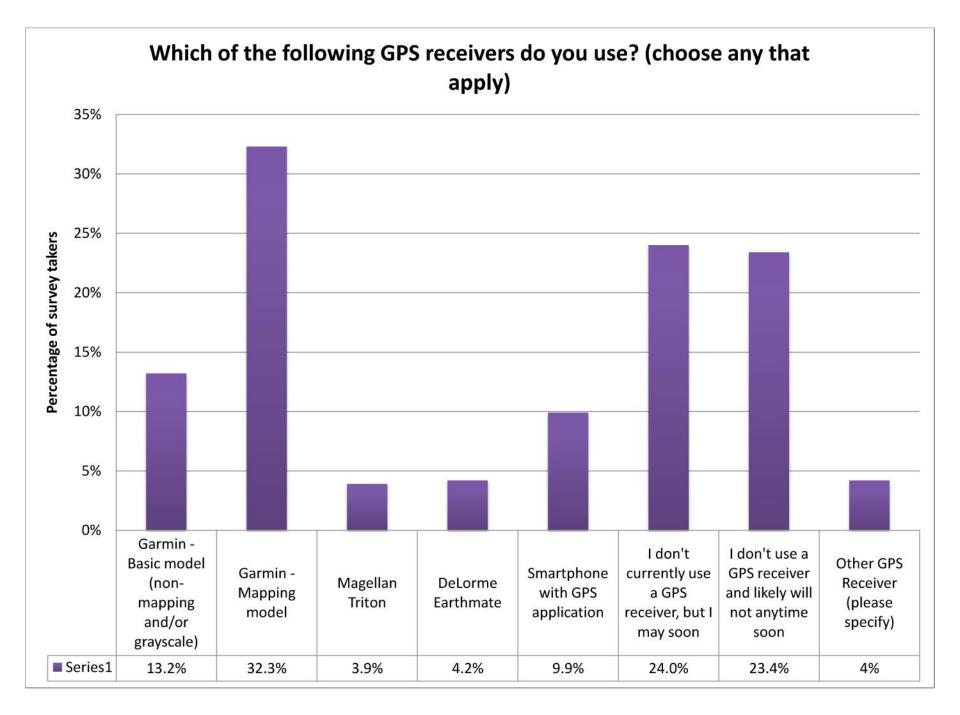
- 318 completed surveys (379 started 84%) as of 7-15-2010
- Distributed 18 days ago through e-mails, TC website, eWalker, online forums/lists

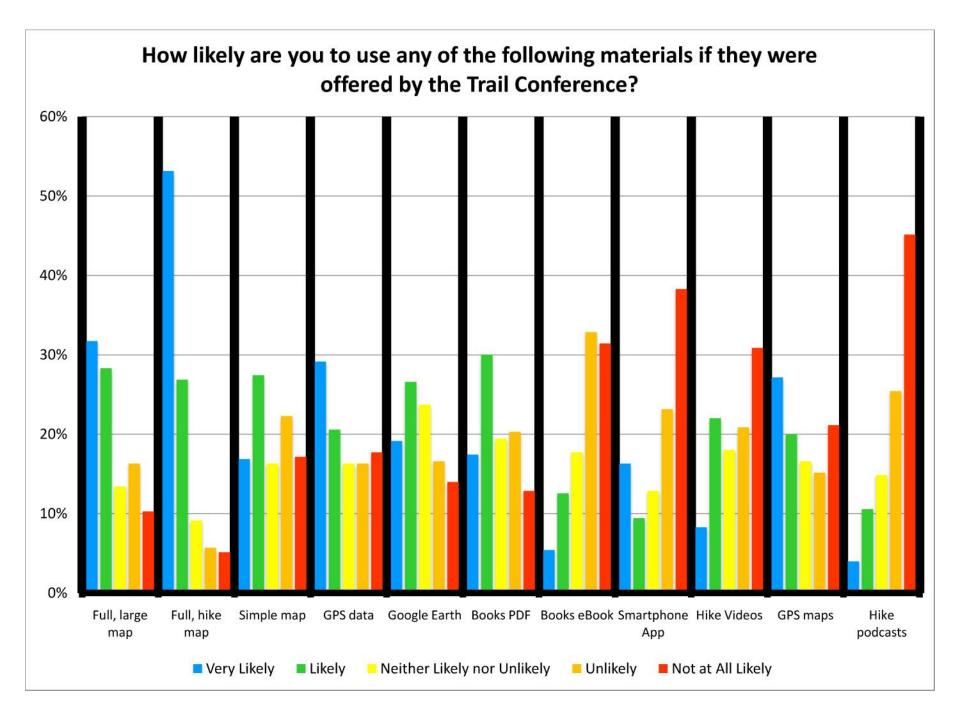


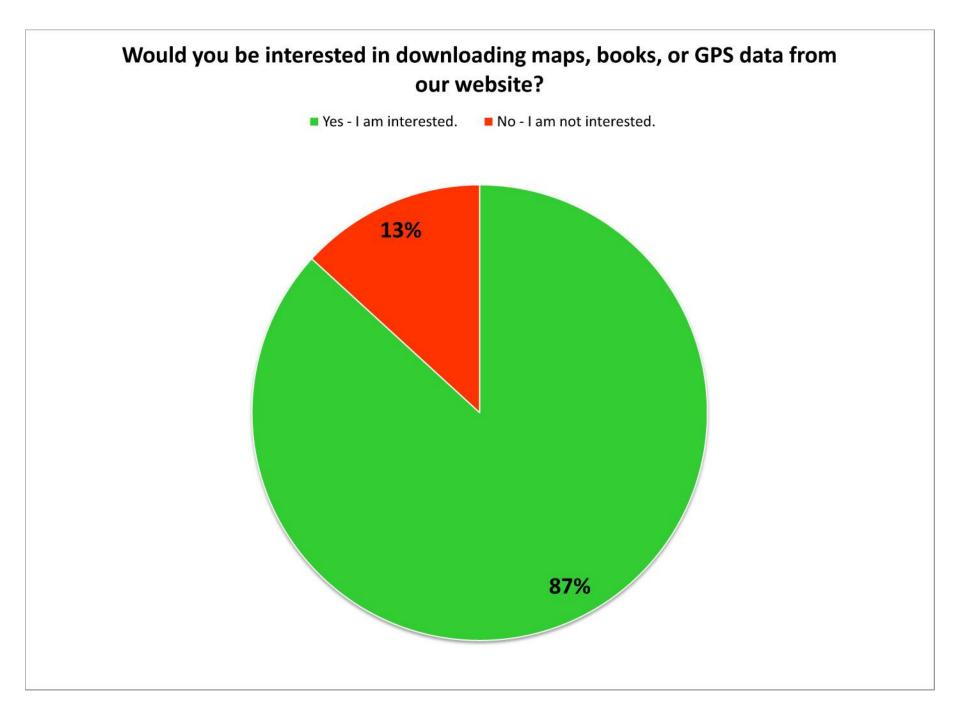


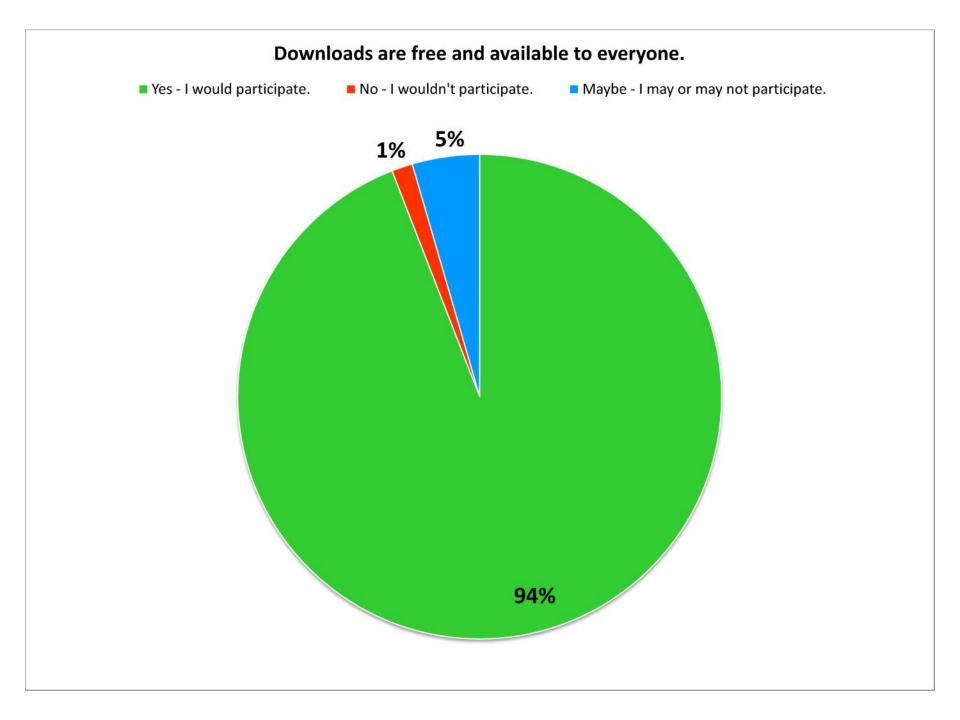


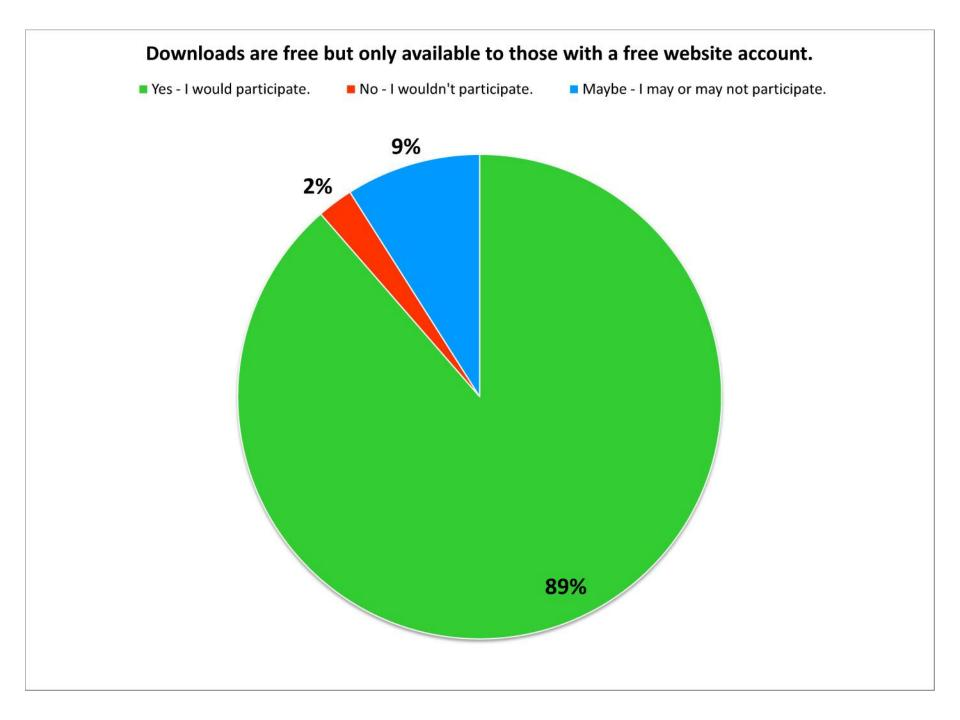


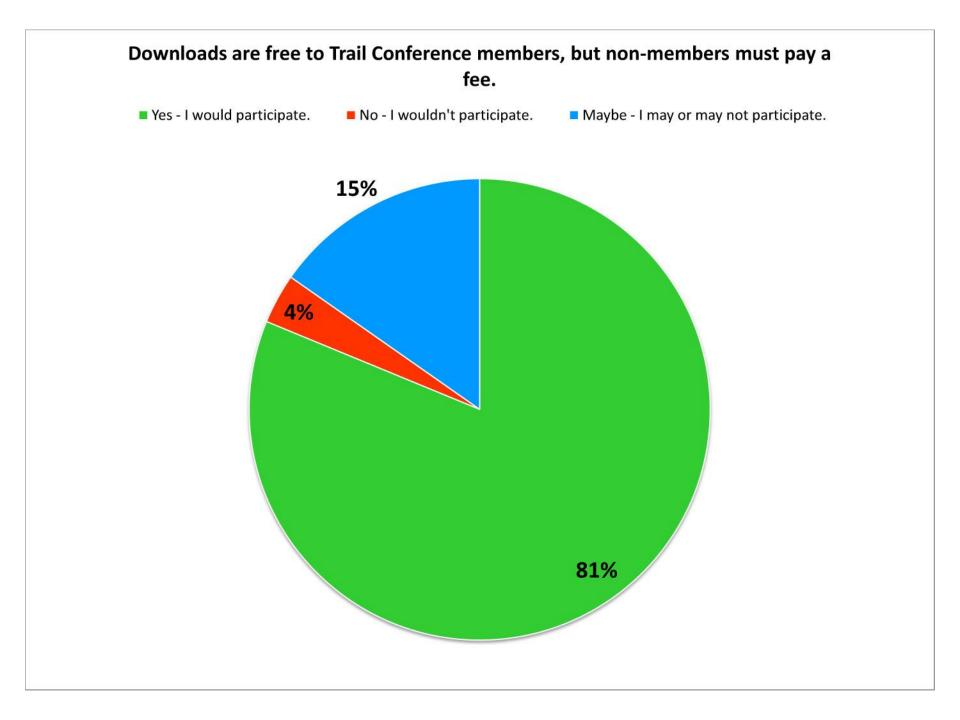




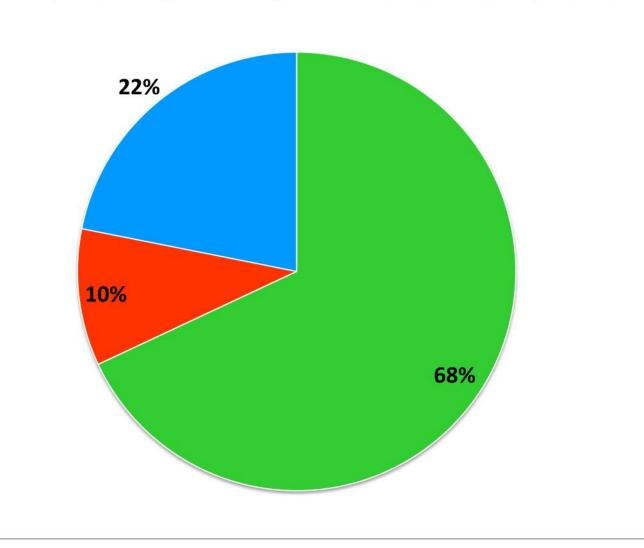




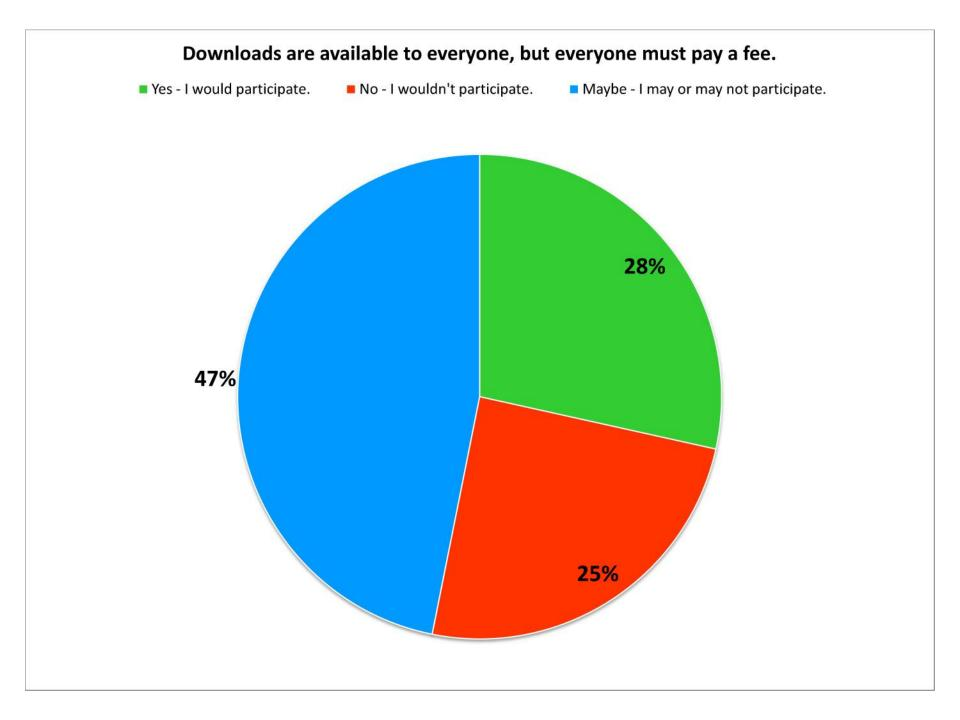




## Downloads for a map/book are free to anyone that purchases that publication (for instance, if someone purchases the Catskill Trails map set, they can download the maps and/or GPS data for free), but everyone else must pay a fee.

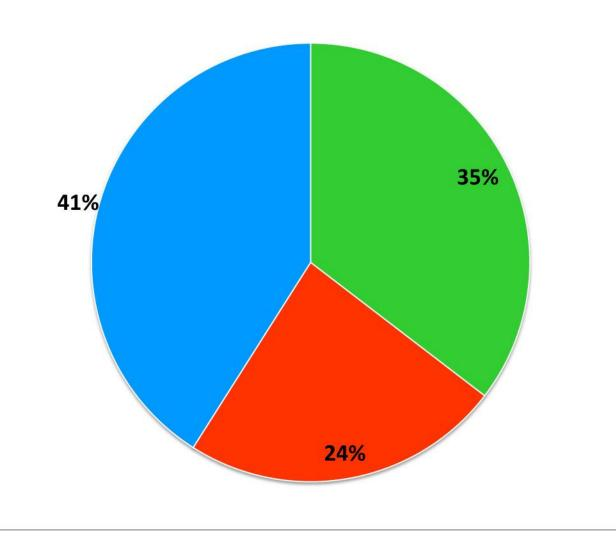


Yes - I would participate.No - I wouldn't participate.Maybe - I may or may not participate.



Downloads for a map/book are available for a reduced price to anyone that purchases that publication (for instance, if someone purchases the Catskill Trails map set, they can download the maps and/or GPS data for a reduced fee).

Yes - I would participate.No - I wouldn't participate.Maybe - I may or may not participate.



Downloads are available to everyone for a fee, and users must purchase a minimum number of 'credits' from which individual downloads can be charged from (for instance, a user may have to pay \$20 for 20 credits that can then be used to download maps for 2 credits each, GPS data for 1 credit each, etc.).

